

Advances in Research

20(5): 1-14, 2019; Article no.AIR.54043 ISSN: 2348-0394, NLM ID: 101666096

Evaluation of Fisheries Management Techniques in Three Wetlands in Bangladesh

Md Golam Mustafa^{1*}

¹Center for Resource Development Studies Ltd., 13C/8C Babar Road, Block B, Mohammadpur, Dhaka 1207, Bangladesh.

Author's contribution

The sole author designed, analysed, interpreted and prepared the manuscript.

Article Information

DOI: 10.9734/AIR/2019/v20i530168

=ditor(s)

(1) Dr. Gamal Abdel-Hafez Mahmoud Bekhet, Assistant Professor, Department of Biological Sciences, King Faisal University,
College of Science, Saudi Arabia.

Reviewers:

(1) Ahasan Habib, Universiti Malaysia Terengganu, Malaysia.

(2) Tioguè Tekounegning Claudine, University of Dschang, Cameroon.

Complete Peer review History: http://www.sdiarticle4.com/review-history/54043

Original Research Article

Received 15 November 2019 Accepted 18 January 2020 Published 24 January 2020

ABSTRACT

Aim: To evaluate the impact of community-based co-management and fisheries management techniques on fisheries production and biodiversity in three large wetlands in Bangladesh.

Study Design: A robust catch assessment approach to measure fisheries production, species composition and biodiversity in large wetlands.

Place and Duration of Study: The study sites are located in three wetlands in Bangladesh, namely *Hail Haor, Kangsha-Malijhee* and *Turag-Bangshi* for a period of two years (2010 and 2011) covering MACH and IPAC working area.

Methodology: Species wise catch and efforts by gear type was monitored through the regular sampling to estimate the annual total catch and fishing effort. Randomly selected samples of the catch by species and effort by gear are recorded for each gear type observed to be operated on the same day. The numbers and weight of all fish species in the catch were recorded. The study also compared results in the last years of MACH initiatives to observe the status of fisheries production (kg/ha) and biodiversity Index (H').

Results: The study indicated that the 2011 annual fish production (kg/ha) increased by 125 and 271% compared to the baseline survey in 1999 in *Hail Haor* and *Kangsho-Malijhee* respectively. The results suggested that *Hail Haor* and *Kangsha-Malijhee* wetlands showed considerably enriched biodiversity over 12 years, whilst, *Turag-Bangshi* showed upwards from 1999 to 2006 and

^{*}Corresponding author: E-mail: drgmustafabd@gmail.com;

decreased in 2010 and 2011. In 2010, fish production was 393, 322 and 139 kg/ha, and in 2011 fishes production was 370, 556 and 88 kg/ha in *Hail Haor*, *Kangsho-Malijhee* and *Turagh-Bangshi* wetlands, respectively.

Conclusions: The assessment indicated that the overall fish production and biodiversity has been improved due to community-based co-management and this lesson could be replicated widely to sustain wetland resources.

Keywords: Fish production; biodiversity; community-based; impact.

1. INTRODUCTION

Bangladesh is the home to numerous rivers, canals, *haors* (deeply flooded low-lying basins), *beels* (deeper depressions in floodplains where in most cases water remains throughout the year), lakes and vast seasonally inundated floodplains [1]. The floodplains of Bangladesh are composed of many types of water bodies, which include some of the world's most important wetlands, harboring hundreds of species of fish, plants and wildlife [2]. The combined deltaic floodplains cover nearly all of the Bangladesh's 147,570 km² area and are formed by a network of the major rivers – the Padma, the Meghna, the Jamuna and the Brahmaputra. These rivers support rich and diverse fish faunas.

Fish is an essential staple food for the people of Bangladesh, and the fisheries sector plays a vital role in the economy through employment generation, nutrition supply and alleviation [3,4]. Fish provides 60% of national animal protein consumption [5]. In addition, the fishing provides directly or indirectly employment to nearly 17.1 million people [6]. Further, the fisheries sector contributed 4.4% to the national GDP, 23.4% to the agricultural GDP and 2.0% to foreign exchange earnings through export of fish and fish products in 2012-13 [6]. However, almost two-thirds of the rural households get involved in fishing during the monsoon season. Several studies indicated that about 80% of rural households traditionally catch fish for food or for sale or both [7,8]. Over 70% of households in the floodplains catch fish either for income or food [9,10]. Floodplains are important sources of fish production. Studies have shown that many small fish species are caught from the seasonal floodplains and lakes, which have provide relatively more essential nutrients than larger fish favored by fish culture programs [11].

Specifically, floodplains contribute to 20.09% of the total annual fish production, followed by rivers and estuaries (4.72%), *beels* (2.51%), the Sundarban wetlands (0.52%) and Kaptai Lake

(0.23%) [5]. The inland open water fisheries of Bangladesh are common property and share two characteristics: it is typically difficult to exclude potential users from gaining access to the resource and each person's use of the resource subtracts from the potential welfare of others. Property rights refer to general recognition that someone can use a resource - "the capacity to call on the collective to stand behind one's claim to a benefit stream" [12]. Seasonally flooded land is mostly privately owned and cultivated, but during the monsoon in moderate-to-deeply flooded lands anyone from the surrounding villages (including the poor) can usually fish, provided this does not damage crops [13]. Over the last two decades, research conducted at different locations around the world has documented many cases of co-management in fisheries [14,15,16,17,18]. Fisheries experts in Southeast Asia now recognize that without the cooperation of fishers to make laws and regulations work their fishery cannot be managed effectively [19,20].

Freshwater fishery resources are declining in Bangladesh due to over exploitation. anthropogenic causes and inadequate management. To improve sustainability of these resources in 1998, the Management of Aquatic Ecosystems through Community Husbandry (MACH) initiative was launched in Bangladesh as a response to these socio-natural environmental concerns -, availability of fish, overfishing, fisheries management, impact of fishing on other elements of the environment and conservation. Through the MACH initiative, co-management approaches were accomplished by securing access rights to fisheries in three key wetlands' (Hail Haor in the sub-district of Sreemongal and Moulvibazar sadar, the Kangsha-Malijhee basin in the sub-district of Sherpur and Jhenaigati and Turag-Bangshi in the sub-district Kaliakoir) to design and implement conservation schemes. These study areas are highly prone to flooding. particularly to flash rushes during the wet season (July-August). The MACH initiative has helped the fishers and resource users to develop

resource management organizations (RMOs) to work in a co-management framework with local government and federations of resource users groups (FRUGs) for fisheries resources management [21]. Management committees (RMOs, FRUGs) were formed for each site through the election of members by participants. The RMOs in the wetland site have their own resource management plans Committees have generally adopted simple conservation-based measures e.g., closed season, closed area, restriction of harmful gears, habitat restoration, reintroduction of indigenous fish species, establishment of small sanctuaries where fishing is not permitted. Members follow a rotational guarding system to prevent poaching of fish from the sanctuaries. The initiative continued until 2005 and co-management organizations worked to secure dry season water, established fish sanctuaries, reduced fishing pressure by exploring alternative income generating activities (AIGAs), promote policylevel coordination, link resource users, and improve local wetland habitats. In 2008, the Integrated Protected Area Co-management (IPAC) initiative began to scale-up natural resource co-management at both at the policy and operational levels. The IPAC initiative was continuation of the co-management approaches that were developed under the MACH initiative, and operated in some of the same wetlands to meet the needs of comanagement arrangements at national, regional, and local levels. Indicators of resource recommendation sustainability and management interventions are also incorporated. Present study was conducted to establish comanagement of three large wetlands, namely Hail Haor, Kangsha-Malijhee and Turag-Bangshi. The objective of this study is to evaluate the impact of community-based co-management of fisheries production and biodiversity through a robust catch assessment.

2. MATERIALS AND METHODS

2.1 Study Area

The study sites are located in the North-east and North-central regions of Bangladesh (Fig. 1). Study sites in the North-east are the intensely flooded areas of Srimongal Upazila (sub district) of the Moulvibazar district and the Jhinaigati Upazila of the Sherpur district encompassing Hail Haor and Kangsha-Malijhee wetlands respectively. During the wet season the maximum area of Hail Haor is about 13,000 ha, but during the dry season, the area is typically

just over 3,000 ha. The Kangsha-Malijhee includes the catchments of the upper Kangsha and Malijhee River system and the wetlands and floodplain have a water area of approximately 8,000 ha during the wet season, which falls to about 900 ha in the dry season [21]. The study sites in the North-central flooded areas of Kaliakoir Upazila of Gajipur district comprised of Turagh-Bangshi wetland. The average water area covers about 10,000 ha at full flood, but diminishes to less than 700 ha at the end of the dry season [21]. The study included six sites in the Hail Haor, four sites in the Kangsha-Malijhee and three sites in the Turagh-Bangshi wetlands, and these were also earlier sites of MACH initiative (Table 1).

2.2 Data Collection

Species wise catch and efforts by gear type was monitored through the regular sampling to estimate the annual total catch and fishing effort. During the sampling day, a census (complete count) of gears by gear type in operation is undertaken. Randomly selected samples of catch by species and effort by gear are recorded for each gear type observed to be operated on the same day. The numbers and weight of all fish species in the catch were recorded. Fishing activity was observed for four days per month, per site, for 24 months (2010 and 2011). Gear census covered the number and types of gears operating in the study sites. Species wise catch statistics for each gear type was recorded.

2.3 Data Analysis

The average number of gear units per day was used to estimate total gear-wise fishing effort by month and by year. Mean gear-wise catch rate was used to estimate total catch for that month, as well as for the whole year. Gear-wise, overall species distributions were calculated from annual catch statistics data. Year-wise, as well as overall species distribution, were calculated from catch statistics. Fisheries production was measured by monitoring a sample of individual catch from defined areas that were used to estimate the total catch in each wetland site.

Annual multispecies catch per unit area (CPUA) was employed as a measure of production at each site:

$$CPUA_{s,y} = \frac{\sum_{m=Jan}^{m=Dec} \sum_{g=1}^{n} Catch_{s,y,m,g}}{MaxArea}$$

Where Catch _{s.y.m.g} is the estimated multispecies catch measured in kg ha⁻¹y⁻¹ by site s, month m, year y, and gear type g.

Fish abundance indicated by multispecies catch per person per day expressed as kg day⁻¹ was employed as a measure of resource sustainability:

$$CPD_{s,y} = \frac{Catch_{s,y}}{Annual \ Fishing \ Days_{s,y}}$$

Where Annual Fishing Days s,y is the estimated total number of days spent fishing by the fishers at site s during y, irrespective of the gear type employed.

The Shannon-Wiener biodiversity Index (H') [22] was used to estimate biodiversity Index (H') and employed for species wise catch in 2010 and 2011. The index is defined as:

$$H' = -\sum_{i=1}^{s} p_i \ln p_i$$

Where, s = number of species and p_i = the proportion of individuals from the i^{th} species in the sample.

MACH initiative also collected fish catch monitoring data during 1999 to 2005, using similar methodology from same study sites and estimated annual catch per unit area (CPUA) and biodiversity Index (H') during 1999 to 2005 [21].

The present study also compared results (CPUA) for *Hail Haor*, and similarly compared results (biodiversity Index (H') for *Hail Haor*, *Kangsha-Malijhee* and *Turagh-Bangshi*, in the last years of MACH initiative to observe status of fisheries production (kg/ha) and biodiversity Index (H').

The present study also employed management information of wetlands across a range of locations and habitats. The paper assess literature review of various co-management projects and policies of the government of Bangladesh [10,13,23,24].

3. RESULTS

3.1 Fish Production

The estimated fish catch for Hail Haor, Kangsha-Malijhee and Turagh-Bangshi were 107 t, 29 t and 16 t, respectively in 2010 and 102 t, 65 t and 10 t, respectively in 2011 (Fig. 2). During 2010, there was substantial variation in catch per unit area (kg/ha) at most sampling sites with overall production of 393 kg/ha in Hail Haor, 322 kg/ha in Kangsha-Malijhee, and 331 kg/ha in Turagh-Bangshi. However lowest production was found 100 kg/ha in Balla beel in Hail Haor, 123 kg/ha in Mokesh beel in Kangsha-Malijhee and 74 kg/ha in Turagh river section in Turagh-Bangshi. Two water bodies (Malijhee beel and Mokesh khal) stand away from this general production trend, and have the highest production of 1,185 and 1,368 kg/ha, respectively.

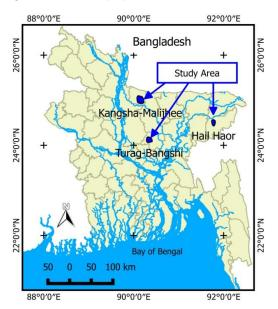


Fig. 1 Map of the study area

Table 1. Study sites by location, habitat, monitoring area and interventions

Name of Cluster	Name of wetland	Name of River section/ Beel	Habitat	Monitoring Area (ha)	* Habitat restoration/ re- excavation	*Fish sanctuary	Closed season	Gear restriction
Sylhet Cluster	Hail Haor	Gopla River Section Cheruadubi Beel Hunamua Beels Almiberi beel Balla Beel Lata River section	River section 41.23 Open Beel 30.4 Open Beel 8.0 Open Beel 30.0 Open Beel 159.09 7.5		54.1 hectare habitat restoration & sanctuary established	49.6 hectare permanent sanctuary established	Closed season during	Small mesh net & mono filament gill
Central	Kangsha-	Kewta Beel	Open Beel	33.04	6.84 hectare habitat	4.0 hectare	May-July	nets
Cluster	Malijhee	Takimari Beel Malijhee River section Doli Beel	Open Beel Open Beel Open Beel	34.75 5.0 44.1	restoration & sanctuary established	permanent sanctuary established	each year	restricted
	Turag-Bangshi	Mokash Beel Mokesh Khal Turag River section	Open Beel Canal River section	100 2.0 14	10.92 hectare habitat restoration and sanctuary established	18.0 hectare permanent sanctuary established		

^{*} Habitat restoration/re-excavation, and fish sanctuary constructed during MACH project period

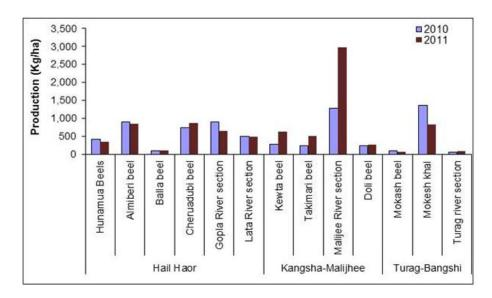


Fig. 2. Estimated annual fish production (kg/ha) for *Hail Haor, Kangsha-Malijhee* and *Turagh-Bangshi* wetland sites in 2010 and 2011

During 2011, there was considerable variations in fish catch (kg/ha) were also observed at most sampling sites with overall production of 370 kg/ha in Hail Haor, 556 kg/ha in Kangsha-Malijhee and 88 kg/ha in Turagh-Bangshi. However, lowest production was also found 107 kg/ha in Balla beel, 74 kg/ha in Mokesh beel and 80 kg/ha in Turagh river section. Correspondingly, in the previous year Malijhee beel and Mokesh khal stood away from this general production value and have the highest production of 1,277 and 1.544 kg/ha. respectively.

Simultaneously fish production (kg/ha) during the MACH intervention of 1999 to 2005 when compared with the current study the fish production (kg/ha) showed increasing trends in *Hail Haor*. Taking account of baseline fish production (kg/ha) during the MACH in 1999 the fish production increased significantly (p<0.05) from an annual average of 171 kg/hectare in 1999 to 385 kg/hectare by 2011.

An annual variation of average catches (kg) person⁻¹ day⁻¹ for different gears in the *Hail Haor, Kangsha-Malijhee* and *Turagh-Bangshi* in 2010 and 2011 are presented in Fig. 3. Generally, in the *Hail Haor* fish catch person⁻¹ day⁻¹ was higher compared to the *Kangsha-Malijhee* and *Turagh-Bangshi*, possibly due to higher fish abundance and higher numbers of professional fishers.

In Hail Haor, the common species caught by all types of gears were Grass carp

(Ctenopharyngodon idella-Valenciennes; 7.9%), Rohu labeo (Labeo rohita-Ham; 7.6%), Pool barb (Puntius sophore-Ham; 6.8%), Bronze feather back (Notopterus notopterus-Pallas; 5.8%), and Spotted snakehead (Channa punctate-Bloch; 5.3%). Analysis of catch data revealed that twenty main species contributed to 77% of the catch by weight in 2011. The annual contribution of the other 65 recorded fish species was 23%. However, the high catches of two exotic species - Common carp (Cyprinus carpio-Linnaeus) and Grass carp (Ctenopharyngodon idella) are notable, it seemed that Common carps have become naturalized in the Gopla River, but the Grass carp is not yet known to breed and reproduce in the wild in Bangladesh [25]. These Grass carps presumably escaped from the rapidly expanding aquaculture enterprises encroaching around the fringes of the Hail Haor. These exotic species did not dominate the catch data from MACH period, but floodplain aquaculture areas have expanded rapidly since the start of the MACH initiative in 1998 and comanagement institutions have been unable to restrict the trends of expansion.

In the Kangsha-Malijhee wetland system the most common species caught by all types of gears were Tank goby (Glossogobius giuris-Ham), Freshwater shark (Wallago attu- Bloch), Spotted snakehead (Channa punctate-Bloch), Freshwater garfish (Xenentodon cancila-Ham) and Banded gourami (Colisa fasciatus-Bloch and Schn), and contributed 13.8%, 11.6%, 10%,

7.9% and 6.6%, respectively. The twenty main fish species contributed to 90% of the total fish catch by weight in 2011. The contribution of the other 42 species was only 10% of the total fish catch by weight.

In the *Turag-Bangshi* wetland system the most common species caught by all types of gears were Pool barb (*Puntius sophore-Ham*), Barred spiny eel (*Macrognathus pancalus-Ham*), Onespot barb (*Puntius ticto-Ham*), Indian glassy fish

(*Parambassis ranga*-Ham), and Swamp barb (*Puntius chola*-Ham) and contributed 15%, 11.7%, 9.4%, 8.2% and 7.6%, respectively. The twenty main species contributed to 96% of the total fish catch by weight in 2011. The contribution of the other 32 species was 4% of the total fish catch by weight. The percentage composition and IUCN status of the twenty main species in *Hail Haor, Kanjsha-Malijhee* and *Turag-Bangshi* wetlands in 2011 were given in Table 2.

Table 2. Species composition by weight for 20 main species in *Hail Haor, Kangsha-Malijhee* and *Turag-Bangshi* wetlands in 2011

IUCN	Hail Haor		Kangsha-Malijl	Turag-Bangsh	ni	
Status Bangladesh	Name of species	%	Name of species	%	Name of species	%
Not	Labeo rohita	7.58	Glossogobius giuris	13.76	Puntius sophore	14.99
threatened	Puntius sophore	6.77	Wallago attu	11.63	Macrognathus pancalus	11.75
	Channa punctatus	5.27	Channa punctatus	9.99	Puntius chola	7.56
	Colisa fasciatus	4.23	Xenentodon cancila	7.88	Channa punctatus	5.70
	Wallago attu	3.54	Colisa fasciatus	6.57	Glossogobius giuris	5.25
	Channa striatus	3.51	Puntius sophore	5.88	Mystus vittatus	4.87
	Anabas testudineus	2.43	Macrognathus pancalus	4.64	Cirrhinus cirrhosus	2.69
	Heteropneustes fossilis	2.30	Heteropneustes fossilis	3.88	Gudusias chapra	2.23
	Clarias batrachus	2.07	Mystus bleekeri	3.18	Channa striatus	1.92
	Mystus bleekeri	2.00	Mystus tengara	2.92	Tetraodon cutcutia	0.98
	Xenentodon cancila	1.99	Lepidocephalus guntea	2.35	Heteropneustes fossilis	0.94
	Mystus tengara	1.76	Amblypharyngodon mola	1.33		
	Catla catla	1.52	Cirrhinus cirrhosus	1.12		
			Catla catla	1.00		
Vulnerable	Notopterus notopterus	5.77	Nandus nandus	1.26	Puntius ticto	9.39
	Nandus nandus	4.66	M. aculeatus	0.97	Parambassi ranga	8.15
	M. aculeatus	1.70			Chanda nama	4.66
					Cirrhinus reba	0.79
Endangered	Channa marulius Labeo gonius	4.08 3.58	Ompak pabda	2.86	Ompak bimaculatus	2.59
Critically Endangered	•		Puntius sarana	4.58		
Data deficient					Puntius gelius	2.57
Exotic species	Ctenopharyngodon idellus	7.93	Ctenopharyngodon idellus	2.62		
•	Cyprinus carpio (communis)	4.26	Cyprinus carpio (specularis)	0.98		
Not evaluated	,				Macrobrachium birmanicum	1.50
					Macrobrachium Iamarrei	4.69
					Macrobrachium malcolmsonii	2.34

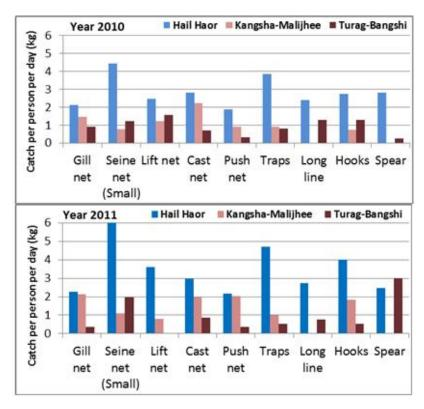


Fig. 3. Annual variations of average catch (kg) per person per day by different gears in 2010 and 2011

3.2 Biodiversity

In 2010, a total of 81 fish species were caught in the *Hail Haor*, while 63 fish species were caught in the *Kangsha-Malijhee* and 62 species were caught in *Turagh-Bangshi*. Whilst, in 2011, a total of 85 fish species were caught in the *Hail Haor*, whereas 62 fish species were caught in the *Kangsha-Malijhee* and 52 species were caught in *Turagh-Banglshi*.

In the Hail Haor, the number of fish species caught in the monitored sites revealed that the maximum numbers of fish species (64) were found in the Alniberi-Lalerdoba, Balla beel (59), Cheruadubi beel (54), Gopla river section (52), Hunamua beel (46) and Lata river section (41). In the Kangsha-Malijhee, the number of species caught in the monitored sites revealed that the greatest numbers of fish species (41) were found in the Malijhee river section, followed by Kewta beel (35), Doli beel (32) and Takimari beel (28). In the Turagh-Bangshi, the greatest number of fish species were found in Mokesh beel (49), followed by Mokesh khal (39) and Turagh river section (35).

In 2011, a total of 85, 62 and 52 species of fishes and prawns were recorded in the Hail Haor. Kangsha Malijhee and Turagh-Bangshi, respectively. In the Hail Haor, the number of species caught in the monitored sites, revealed that the maximum number of species (62) were found in the Alniberi-Lalerdoba, Balla beel (57), Cheruadubi beel (47), Gopla river section (49), Hunamua beel (41) and Lata river section (34). In the Kangsha-Malijhee, the number of species caught in the monitored sites revealed that the maximum number of species (42) were from the Malijhee river section, and were followed by Kewta beel (34), Takimari beel (34) and Doli beel (26).

Taking into account the results of MACH during 1999 to 2005 the numbers of fish species were found higher in the *Hail Haor* system during 2010-2011, when compared with the MACH impact years. However, numbers of fish species were found lower in the *Kangsha-Malijhee* and the *Turagh-Bangshi* systems during 2010-2011, when compared with the results of MACH initiatives. No significant difference was found between MACH and the present study (ANOVA

on number of species, P=0.12). The results of this study clearly show that sustaining fish populations have been established in all three sites and there has been a move away from the traditional top down approach to the promotion of co-management in Bangladesh. Fishes obviously depend on wetland food webs and ecosystem in many different ways. This study shows that the variation of species diversity of six monitored sites appeared to be attributable to varied habitats, and varieties of fish species depending on the particular ecological niche of wetland types in the *Hail Haor* ecosystem (Fig. 4).

In 2010, the Shannon-Weiner biodiversity index (H') in the Hail Haor ranged from 2.81 to 3.58, whereas in the Kangsha-Malijhee ranged from 2.27 to 2.80 and in the Turagh-Bangshi ranged from 2.40 to 2.90. However, in 2011, fish biodiversity ranged from 2.01 to 3.31, 2.13 to 2.66 and 1.60 to 2.56 in the Hail Haor ranged from 2.01 to 3.31, while in the Kangsha-Malijhee ranged from 2.13 to 2.66 and in the Turagh-Bangshi ranged from 1.60 to 2.56. The comparison of biodiversity index (H') between 2010 and 2011 for 13 sites, based on all species were shown in Fig. 5. The index revealed that fish biodiversity has increased in Hail Haor and Kangsha-Malijhee when compared with the MACH years during 1999-2005. However, the fish biodiversity has decreased in the Turagh-Bangshi site when compared with the MACH years 1999-2005.

The present results on fish production (kg/ha), biodiversity (H') were compared to the MACH intervention results to determine the impacts of management by the co-management organizations. The results suggested that, the Hail Haor and the Kangsha-Malijhee sites showed considerably improved biological fish diversity (number of species) in 2011 when compared with the baseline and impact period under the MACH initiative in 2005. However, fish biodiversity decreased in the Turagh-Bangshi wetlands as compared to the MACH initiatives results. Simultaneously, fish production (kg/ha) increased to 370 kg/ha in the Hail Haor (when compared with 322 kg/ha in the last two years of MACH initiative) and to 556 kg/ha in the Kangsha-Malijhee (when compared with 307 kg/ha in the last two years of MACH initiative). The results also suggested that, occurrence of exotic fish species in the wild condition of wetlands might be a new challenge in the Hail Haor. The present study suggested that the harvest of exotic fish species (Grass carp,

Common carp, Mirror carp, Bighead carp and Silver carp) from the river within the *Hail Haor* was a considerable component of the open water fish catch. In the *Turagh-Bangshi* system, fish catches decreased to 139 kg/ha in 2010-11 and as low as 88 kg/ha in 2011-12 compared with 278 kg/ha in the last two years of MACH initiative.

3.3 Policy and Management Implications

The wetlands are owned by the government of Bangladesh and are termed as Jalmohals and access right is subject to obligatory leases as per national policy guidelines [26]. The implementing agencies of the Jalmohol Management Policy 2009 is the Ministry of Land (MoL). Besides, the Department of Fisheries, Ministry of Agriculture, Bangladesh Water Development Board, and the Ministry of Environment and Forest were involved in implementing policies and Acts associated with wetland resources [27]. The policy keeps the provision that relevant ministries can have Jalmohals (wetlands) in development projects for 6 years with the provision for one term renewal. However, the policy lacks provisions for continuation of access rights of the involved CBOs/RMOs beyond the project and Jalmohals would return to MoL, and put on regular leasing systems again [28]. Management system in Hail Haor, Kangsha-Malijhee and Turag-Bangshi includes resource management organizations (RMOs) as co-management organization. The RMOs were formed by involving all resource users and stakeholders from the adjacent wetland regions. The RMOs work closely with fisheries resources users' groups (FRUGs) and both organizations operate with the support of the Department of Fisheries (DoF). Although several donors supported projects have demonstrated best practices and a number of fish sanctuaries and protected swamp forests have been established in the wetlands, yet the RMOs have no influences over the leased out wetlands (Jalmohals). The leasing policy, which has led to severe competition for wetland resources, has reduced the success of comanagement.

Wetlands management is not specified separately in water management activities of Bangladesh [29]. Government policy and management activities are associated to more exploitation of wetland resources rather than their development, renewal and sustainable use. Besides, several natural and anthropogenic barriers and constraints have been severely

affecting the sustainability of wetland resources [28]. Thus, unsustainable development activities by several relevant government agencies have

greatly accelerated the process of degradation of wetlands.

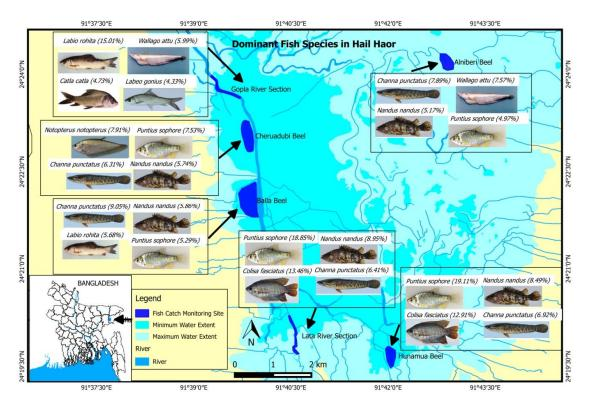


Fig. 4. Distribution of dominant fish species in each of the six monitored sites based on 2011 fish catches in the *Hail Haor*

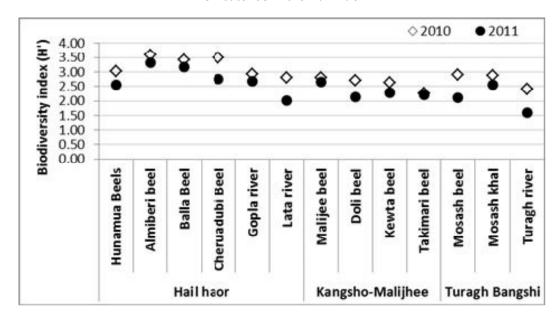


Fig. 5. Shannon-Weiner biodiversity index (H') in all monitored wetland sites of Bangladesh in 2010 and 2011

The aims of co-management in the wetland ecosystem is to improve resources management, restoring ecosystems and establishing local fishing rules to sustain harvests of fish. The major interventions with project support taken by local communities are habitat restoration and making fish sanctuaries, re-stocking some lost species, restoring and protecting wetland habitat, introduction of fishing bans in the breeding season and bans on hunting birds.

The key purpose of the fish catch monitoring program was to assess changes in fish catches and fish diversity as indicators of comanagement impacts, and to develop evidence-based recommendations for management actions that co-managers could implement to further improve conservation of ecosystems, habitat management, and ensure sustainable use of the fisheries resources of wetlands. The recommendations from several ongoing and completed projects were placed and shared at National Policy Dialogue in order to develop a consensus on the recommendations from which policy can be reformed [28].

Appropriate land and water use policies related to wetlands need to be implemented and awareness of the importance of wetlands at all levels need to be created. All existing fish sanctuaries and swamp forests should continue to be protected by RMOs and FRUGs. The government should enforce rules and limits on fishing by or through leaseholders to allow survival of large fish to reproduce, including closed season and areas. Besides, policy and action plans are urgently needed for the sustainability of wetlands, without which, the future of wetlands in Bangladesh is greatly uncertain.

4. DISCUSSION

Generally, in the *Malijhee beel* fish catch was found higher due to species richness, which, coincided with the findings of [30], who obtained higher fish production associated with higher species richness. However, the production per haul in different catchments in the *Chalan beel*, year and months had significant differences due to seasonal variation, water depth and biological condition of fishes [31].

Estimates of the mean CPUA slope coefficient, representing annual rates of change in fish production, were found to vary significantly (p<0.05) with habitat type [32]. Besides, study

revealed that the fishing capacity was different in some water bodies and the closed season or the sanctuaries were similarly effective so, future research needed to make a harmonized strategy for science and sustainable fisheries production [32]. Moreover, the study showed that production increased over the duration, due to the community management approach, which encourages participation of fishers, beneficiaries and communities in managing the renewable fishery resources [33].

To address the question: "does community based fisheries management bring sustainable benefits to fisher communities"? The study found that in fish abundance, indicated by an annual average daily catch rates by fishers, were increased by 72% of the 64 monitored sites, with an average increase of 17% per year [34]. Besides, income derived from fishing activities is influenced by several factors, such as catch rates of different species, ownership of gear, family participation in the work process, number of active fishing days and fish price [35]. In Malawi user participation in fisheries resource management or co-management have in some cases promoted sustainable utilization of resources and fishing communities have claimed tangible benefits in their fishing activities [36].

Fish biodiversity: Out of Bangladesh's 260 freshwater species [37]), more than 40% are now threatened with national extinction [38] and may soon follow the path of other wetland fauna and flora. However, the study showed that biodiversity index (H') increased in the river Titas (G-G part) from 1997-2002 due to the community management approach [33]. Disconnecting the river channel from its floodplain has obvious negative impacts on biodiversity [39,40]. In addition, study showed that, the Turagh-Bangshi site was seriously affected by industrial pollution during the last decade and species diversity and numbers of fish have dramatically dropped there [41]. The resource users were empowered with a collective effort to build institutions and implement sustainable use practices resulting in the wetland resilience of the resources [42].

Pollution from the surrounding industrial establishments has adversely impacted the fishery in the *Turagh-Bangshi* wetland [41]. Here water quality problems that arose with the extensive growth of textile related industries during the MACH period have continued to affect adversely the wetland fish biodiversity and catches [43]. Nonetheless integrated and co-

management works to negotiate and conserve cleaner and healthy natural fish production systems and adoption of the mandatory effluent treatment plants by the industries are yet to bear fruit.

Inland open water fishery resource system holds multiple stakeholders in its utilization and management, and fishers often report that fish and other aquatic resources have declined, hence present analysis provide means to reverse this trend by helping communities to adopt comanagement, which is vital to manage fishery resources sustainably. Most recently, the dynamism inherent in the co-management process has been highlighted in relation to knowledge generation, social learning, and adaptation to transformative changes Attention has been focused on the appropriateness and productiveness of interventions in terms of piloting and nurturing resilience in social-ecological systems [45,46]. Although this paper identifies the impacts of comanagement on fisheries and biodiversity, concerted effort is required to undertake systematic and comparative analysis of the fisheries co-management process across various contexts and ecosystems.

5. CONCLUSION

The assessment indicated that the overall fish production and biodiversity has been improved due to community-based co-management and this lesson could be replicated widely to sustain wetland resources. Community-based comanagement system should continue in the long through the resource management organizations and this lesson could be replicated widely to sustain wetland resources. Wellmanaged capture fisheries in freshwater wetlands are diverse and inherently resilient to environmental variability and drifts including climate changes; hence these need priority conservation initiatives. However, policy, create more sanctuary, coordination between Fisheries Department and Land Ministry and effective action plans are needed for the sustainability of wetlands in Bangladesh.

DISCLAIMER

The products used for this research are commonly and predominantly use products in our area of research and country. There is absolutely no conflict of interest between the authors and producers of the products because we do not

intend to use these products as an avenue for any litigation but for the advancement of knowledge. Also, the research was not funded by the producing company rather it was funded by personal efforts of the authors.

COMPETING INTERESTS

Author has declared that no competing interests exist.

REFERENCES

- Rahman AKM. Freshwater fishes of Bangladesh, Dhaka: Zoological Society of Bangladesh. Department of Zoology, University of Dhaka, Dhaka, Bangladesh; 1989
- Thompson P, Mazumder A. Fisheries for the future: restoring wetland livelihoods in Bangladesh, World Resources 2008: Roots of Resilience – Growing the Wealth of the Poor. Washington DC: WRI; 2008.
- Alam FM. Linkage between Fisheries Poverty and Growth: Bangladesh Case Study. A Report Prepared for the Program of Advisory and Support Services and DFID PASS Award of Contract, AG0213H. 2005;1-80.
- 4. Nasir Uddin M, Mokammel M, Humayun MH. Profile of Key Aquaculture Technologies and Fishing Practices, Department of Fisheries, Dhaka, Bangladesh; 2003.
- DoF (Department of Fisheries). 2 National Fish Week 2015 Compendium (In Bangla). Department of Fisheries, Ministry of Fisheries and Livestock, Bangladesh. 2015;1-148.
- DOF (Department of Fisheries). National Fish Week 2014 Compendium (In Bangla). Department of Fisheries, Ministry of Fisheries and Livestock, Bangladesh. 2014:1-144.
- FAP (Flood Action Plan). Fisheries Studies and Pilot Project, Final Report. Overseas Development Administration (ODA), UK; 1994.
- Thompson PM, Hossain MM. Social and distributional issues in open water fisheries management in Bangladesh, In: Petr, T., (Eds.) Inland Fishery Enhancements: Paper Presented at the FAO/DFID Expert Consultation on Inland Fishery Enhancements. Dhaka, Bangladesh. 7-11 April 1997. FAO Fisheries Technical Paper No. 374. FAO, Rome. 1998;351-370.

- Minkin SF, Rahman MM, Halder S. Fish biodiversity, human nutrition and environmental restoration in Bangladesh. In: Chu-fa Tsai, Ali MY (Eds.) Open Water Fisheries of Bangladesh. Dhaka: The University Press Limited, Bangladesh. 1997;183-199.
- Thompson PM, Sultana P, Islam MN, Hossain MM, Kabir MA. An assessment of co-management arrangements developed by the Community Based Fisheries Management Project in Bangladesh. Paper presented at the international workshop on fisheries co-management, 23-28 August 1999, Penang, Malaysia; 1999.
- Minkin SF. Flood control and nutritional consequences of biodiversity of fisheries, FAP-16 (Environmental Study). ISPAN, Dhaka.1989;1-76.
- Bromley D. Environmental and economy: Property rights and public policy, Cambridge M.A: Basil Blackwell; 1991.
- 13. Thompson PM. Lesson from Community Based Fisheries Management in Bangladesh, Briefing paper. WorldFish Center, Bangladesh; 2004.
- Berkes F, Fast H, Berkes MK. Comanagement and partnership arrangement in fisheries resource management and in aboriginal land claims agreements, University of Manitoba, Winnipeg, Canada; 1996.
- Jentoft S, Kristofferson T. Fishermen's comanagement: The case of the Loftoten fishery, Human Organization. 1989;48:355-365
- 16. Mustafa MG. Co-management experience in Bangladesh, What need to be done towards coastal and marine fisheries for Integrated Coastal Management (ICM), In: Support to sustainable management of the BOBLME Project. Bangladesh Fisheries Research Institute, Integrated Coastal Management (ICM) in Bangladesh, SBOBLME: Pub./Rep.5. 2012;45-56.
- Pomeroy R, Viswanathan K. Experiences with fisheries co-management in Southeast Asia and Bangladesh. in: Wilson DC, Raakjaer NJ, Degnbol P (Eds), The fisheries Co-management Experience: Accomplishments, Challenges and Prospects. Kluwer Academic Publications, Dordrecht. The Netherlands. 2003;99-118.
- 18. Sen S, Raakjaer NJ. Fisheries comanagement: A comparative analysis. Marine Policy. 1996;20:405-418.

- 19. Kuperan K, Mustapha N. Small-scale coastal fisheries and co-management. Marine Policy. 1994;18(4):306-13.
- 20. Yamamoto T. An overview on fisheries management at global level with particular reference to community-based fisheries management systems. Paper presented at 7th Biennial Conference of the International Institute of Fisheries Economics and Trade, Taipei, Taiwan; 1994
- 21. Thompson PM, Ashoke KD, Darrel LD, et al. Changes in biodiversity with wetland restoration and fish reintroduction. MACH Technical Paper 5. Winrock International, Dhaka, Bangladesh; 2007.
- Shannon CE. A mathematical theory of communication. Bell System Tech. J. 27. 1948;37-423,623-656.
- 23. Halls AS, Mustafa MG, Malcolm D. Community-based Fisheries Management Approach Adopted in Bangladesh. Advances in Research. 2017;11(6):1-17. [Article no. AIR.36320]
- 24. Malcolm D, Usha K. Turning the Tide, Community Based Fisheries Management, Protecting the Poor and the Environment, Booklet 1, The WorldFish Center, Bangladesh; 2006.
- IPAC (Integrated Protected Area Comanagement). Fish catch monitoring report. Integrated Protected Area Comanagement Project. International Resources Group (IRG), Submitted to USAID/Bangladesh. 2011;1-45.
- 26. MoL (Ministry of Land). Jalmohal-information, Ministry of Land, Government of Bangladesh; 2013.
- Supria A. Local level perspectives of wetland management policy and practices in Bangladesh: A Case of Hakaloki Haor. Thesis-Master of Natural Resources Management, Natural Resources Institute, The University of Manitoba; 2015.
- 28. DOF (Department of Fisheries). Strengthening Governance in Wetlands and Water Bodies Management Policies in Bangladesh. Policy Note. Wetland Biodiversity Rehabilitation Project (WBRP), Department of Fisheries, Bangladesh. 2013;8.
- Talukder B, Nobukazu N, Rashid MS. State and management of wetlands in Bangladesh. Landscape Ecol Eng. 2009;5: 81-90.
- Azher SA, Khanom FS, Dewan S, Wahab MA, Habib MAB. Impacts of fish

- sanctuaries on microbenthic organisms in a haor river, the Mosherkandi Boranpur, Kishoreganj, Bangladesh Journal of Fisheries. 2007;30:11-22.
- Sayeed MA, Salam MA, Mostafa ARH, Wahab MA. Efficiency of fishing gears and their effects on fish biodiversity and production in the Chalan Beel of Bangladesh. European Scientific Journal. 2014;10(30):294-309.
- Halls AH, Mustafa MG. Final Assessment of the Impact of the CBFM Project on Community-Managed Fisheries in Bangladesh, Report to the WorldFish Center, Bangladesh. 2006;1-83.
- 33. Mustafa MG. Fishery resources trends and community-based management approaches adopted in the river Titas in Bangladesh. International Journal of River Basin Management. 2009;7(2):135-145.
- 34. Mustafa MG, Halls AS. Community Based Fisheries Management-Fisheries Yields and Sustainability, Policy Brief 2, WorldFish Center, Bangladesh and South Asia Office. 2006;1-4.
- Mustafa MG, Brooks AC. Status of fisheries resource and management application in the open Beels of Bangladesh: A Comparative Case Study. Asian Fisheries Science. 2008;21:189-203.
- Steve D. Fisheries co-management and its benefits: The case of small scale fisheries in Malawi. IIFET 2012 Tanzania Proceedings; 2012.
- 37. Rahman AKA. Freshwater fishes of Bangladesh, 2nd Eds., Zoological Society of Bangladesh, Dhaka, Bangladesh; 2005.
- IUCN. Red Book of Threatened Fishes of Bangladesh, The World Conservation Union (IUCN), Dhaka, Bangladesh. 2000; 1-116.

- Schiemer F, Keckeis H, Winkler G, et al. Large rivers: The relevance of ectonal structure and hydrological properties for the fish fauna, Archives fur Hydrobiologie Supplement. 2001;135(2-4):487-508.
- Robinson CT, Tockner K, Ward JV. The fauna of dynamics Riverine landscapes. Freshwater Biology. 2002;47:661-677.
- Afrin A. People's Perception of Environmental Pollution in Mokosh Beels, Bangladesh. In: Fox J, Mustafa MG, Quazi SA, Miles WB, Conningham EJ, Chassels M (Eds.), Rural Livelihoods and Protected Landscapes: Co-management in the Wetlands and Forests of Bangladesh. East-West Center, Honolulu, Hawaii. 2010; 85-98.
- 42. Mijanur MR, Anwara B. The Strategy of empowering poor for wetland resources conservation in Bangladesh, Journal of Human Ecology. 2010;31(2):87-92.
- 43. Ferdousi UK. Sustainable rural livelihoods and co-management intervention: The Case of Mokosh Beel, Gazipur, Bangladesh. In: Fox, J., Mustafa, M.G., Bryan, R.B., Stephen, M.B., laurie, D. (Eds.) Connecting Communities and Conservation: Co-management Initiatives Implemented by IPAC in Wetlands and Forests of Bangladesh. East-West Center, Honolulu Hawaii. 2013;1-206.
- 44. Berkes F. Evolution of co-management: Role of knowledge generation, bridging organizations and social learning, Journal of Environmental Management. 2009;90: 1692-1702.
- 45. Berkes F, Colding J, Folke C. Navigating social-ecological systems, Cambridge University Press, Cambridge, UK; 2003.
- Schultz L. Nurturing resilience in socialecological systems, Dissertation. Stockholm University, Stockholm, Sweden; 2009.

© 2019 Mustafa; This is an Open Access article distributed under the terms of the Creative Commons Attribution License (http://creativecommons.org/licenses/by/4.0), which permits unrestricted use, distribution, and reproduction in any medium, provided the original work is properly cited.

Peer-review history:
The peer review history for this paper can be accessed here:
http://www.sdiarticle4.com/review-history/54043